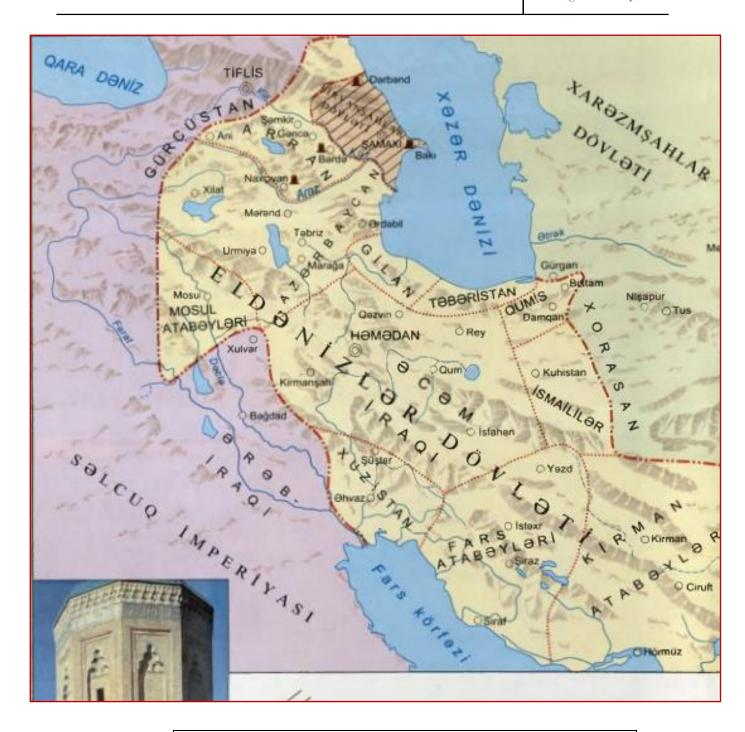
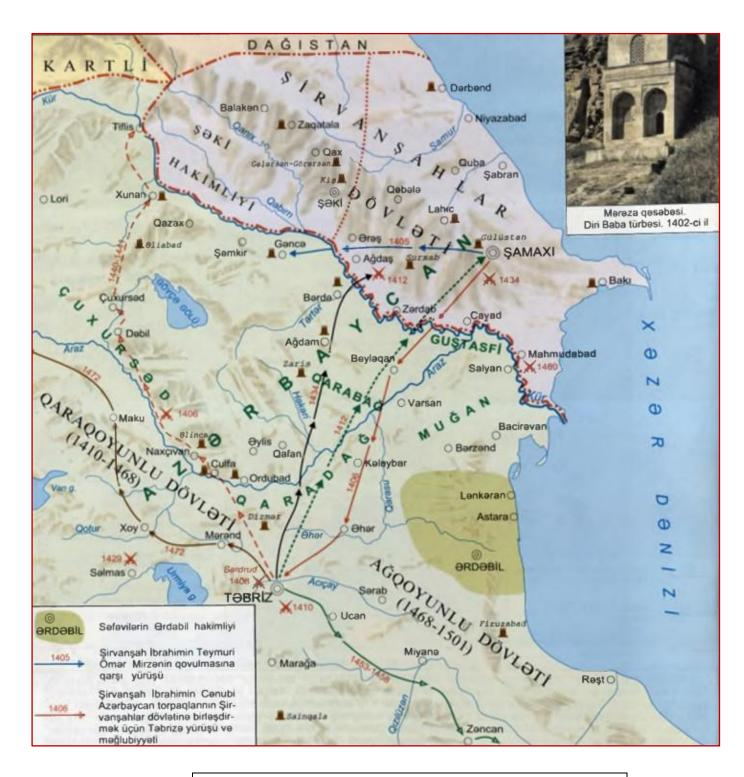
MAPS



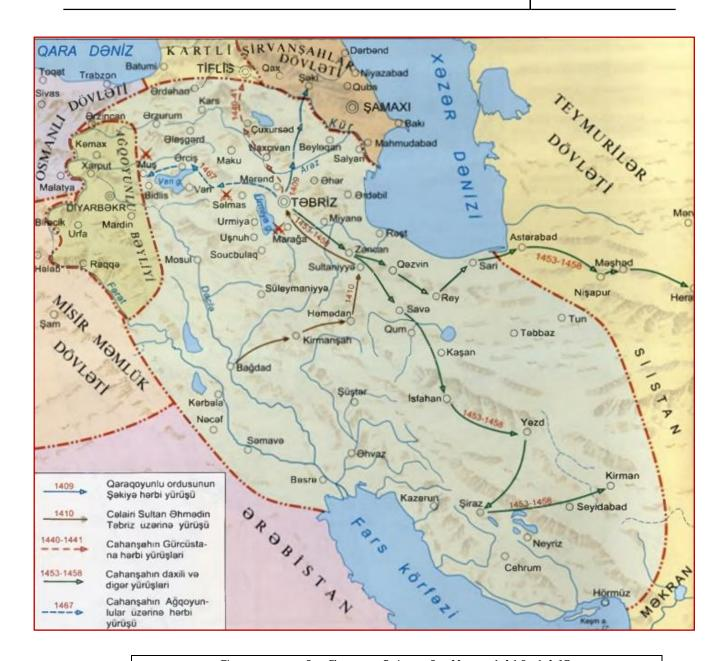
Azerbaijan. 6th-7th centuries.



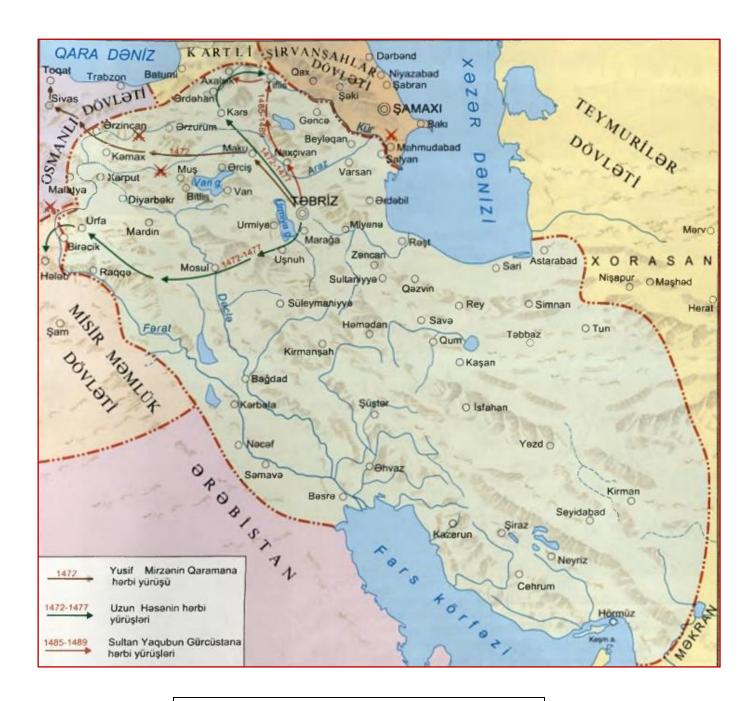
Atabeys State of Azerbaijan. 1136-1225.



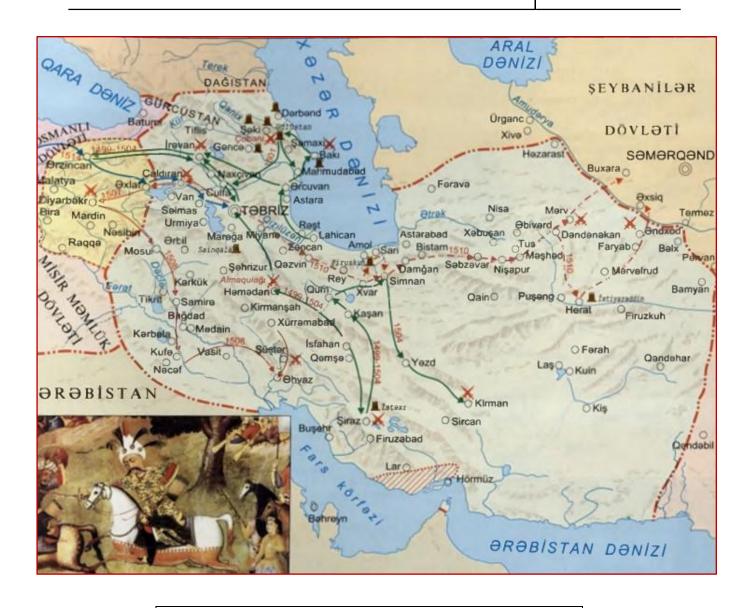
Azerbaijan. 15th century.



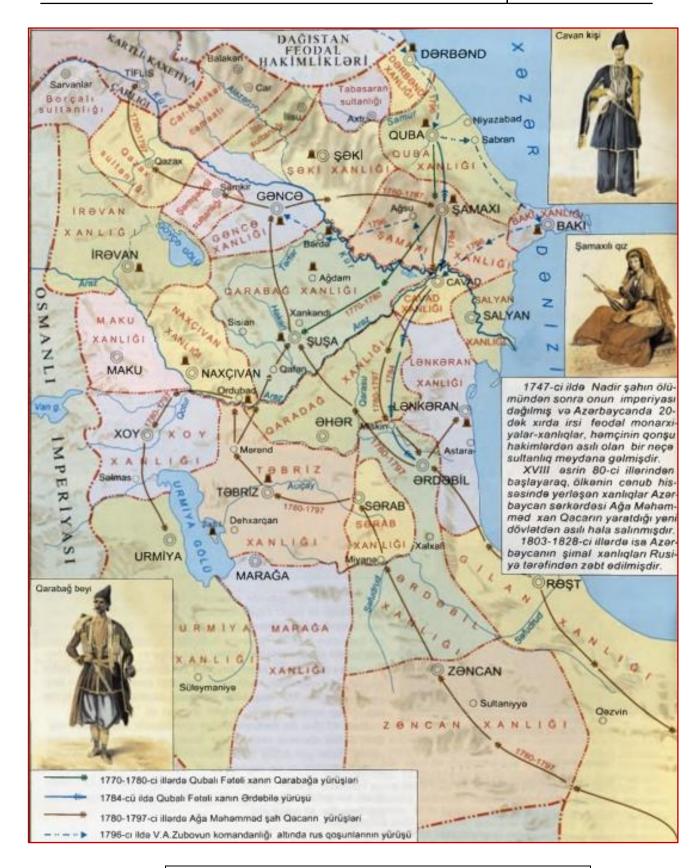
Garagoyunlu State of Azerbaijan. 1410-1468.



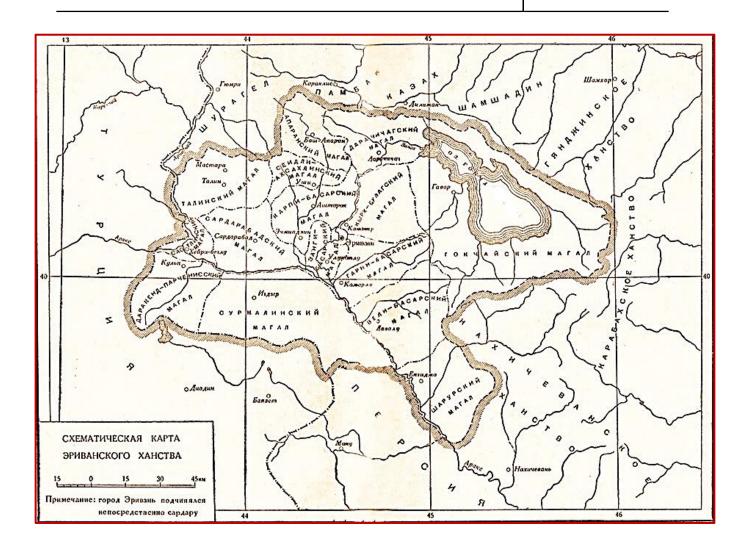
Aghgoyunlu state of Azerbaijan. 1468-1501.



The Safavis State of Azerbaijan.



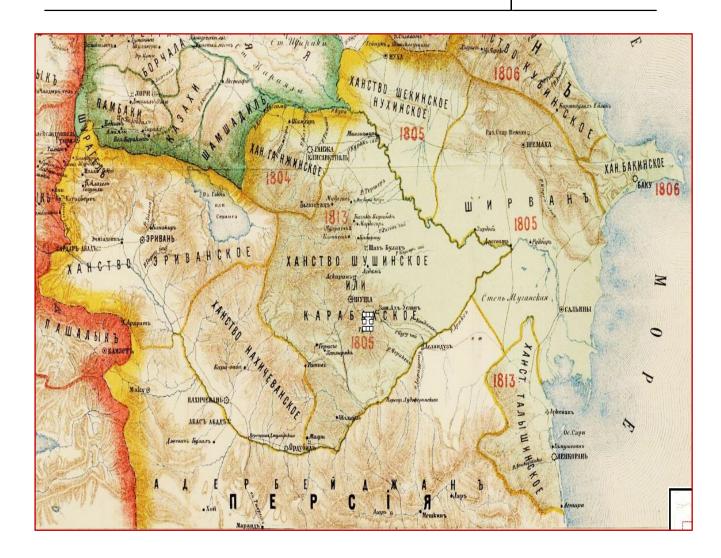
The period of Azerbaijani Khanates.



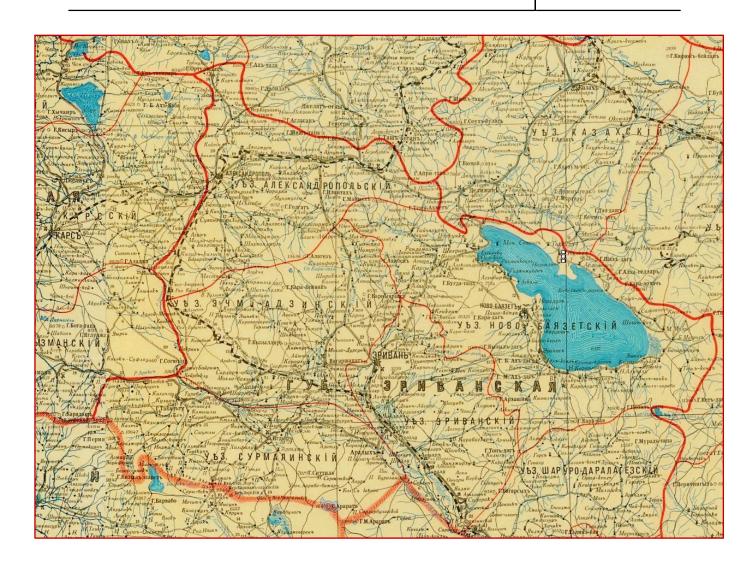
Map of the Iravan Khanate. 1827.



Map of the Caucasus. 1801-1813.



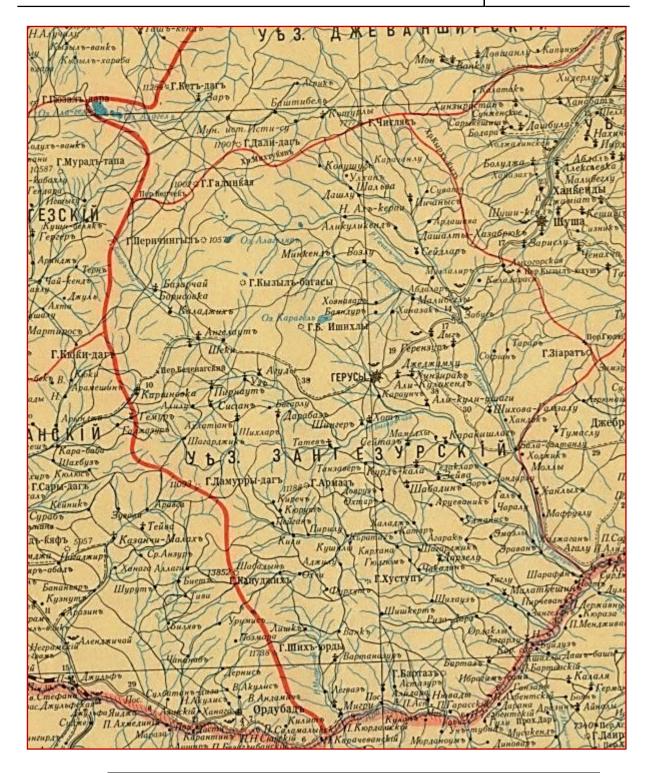
Map of the Caucasus. 1801-1813. Fragment.



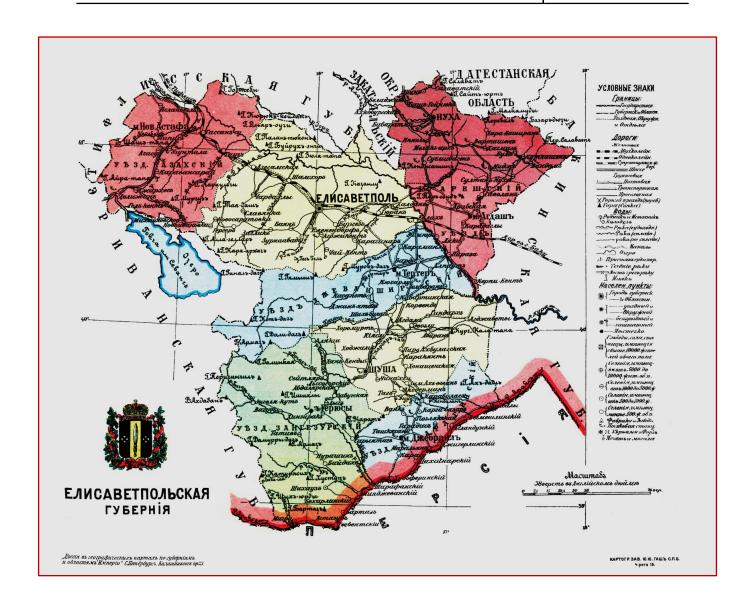
Iravan Province. 1903.



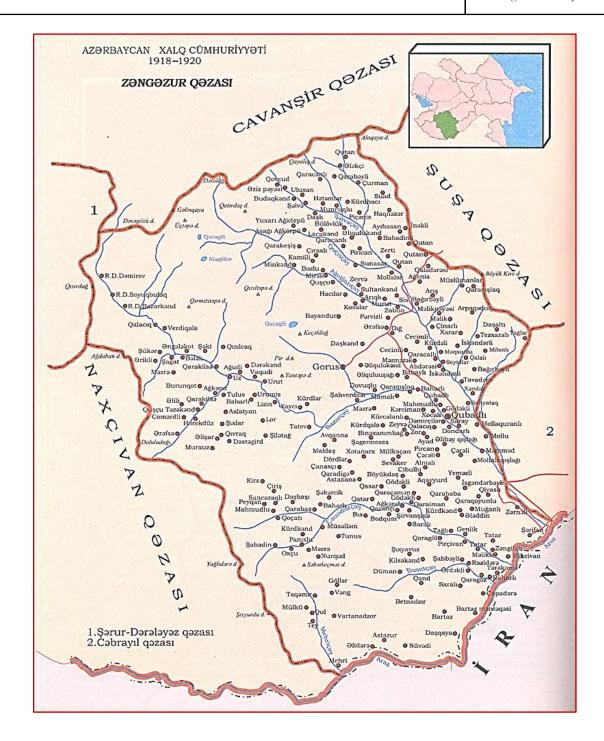
Iravan Province. 1905.



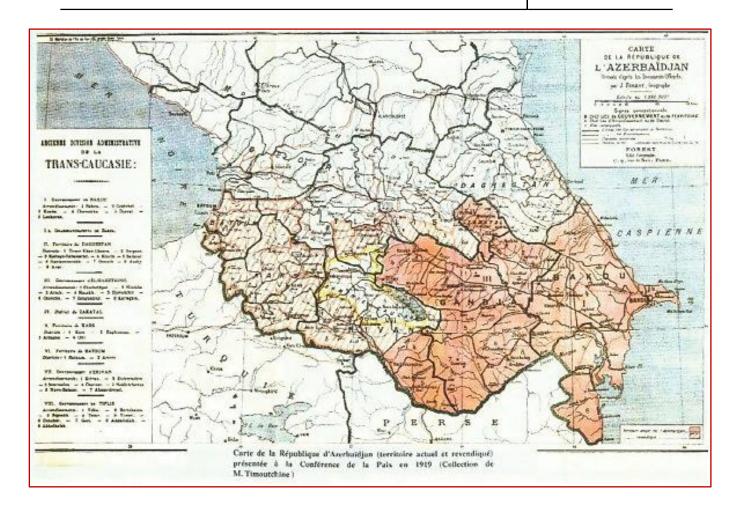
Zangezur Province. 1903.



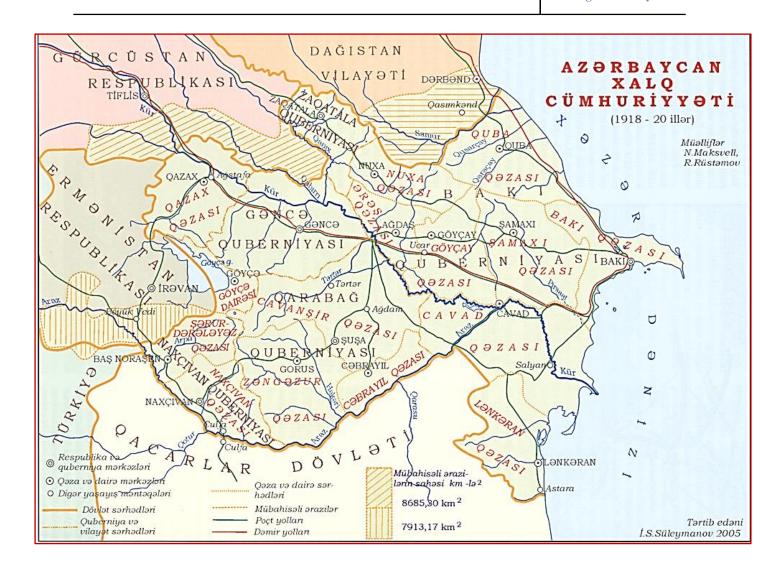
Yelizavetpol (Ganja) Province. 1905.



Zangezur Province. 1918-1920.



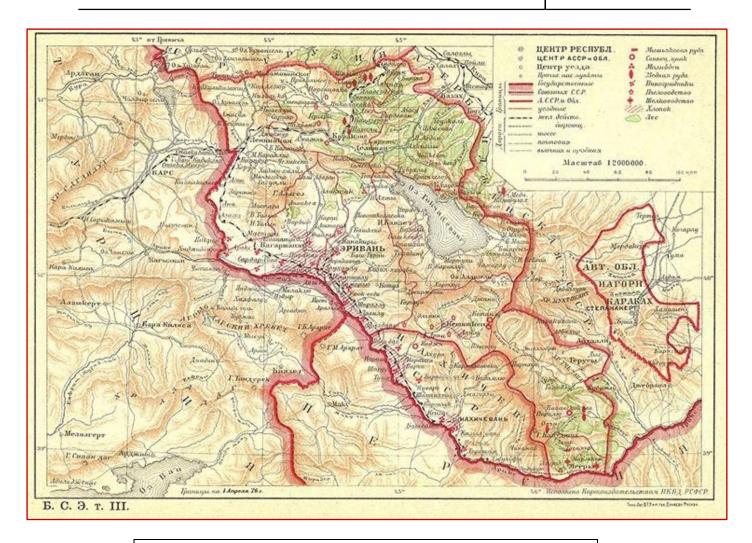
The map presented by the delegation of the Azerbaijan Democratic Republic to the Paris Peace Conference. 1919.



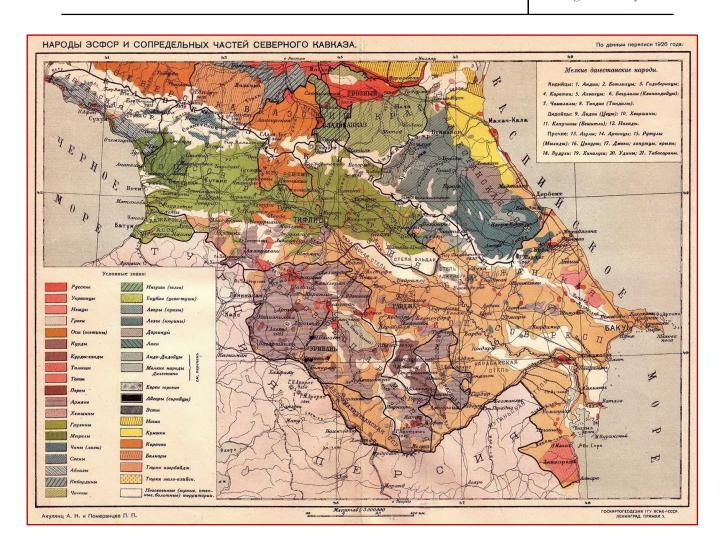
The map of the Azerbaijan Democratic Republic. 1918-1920.



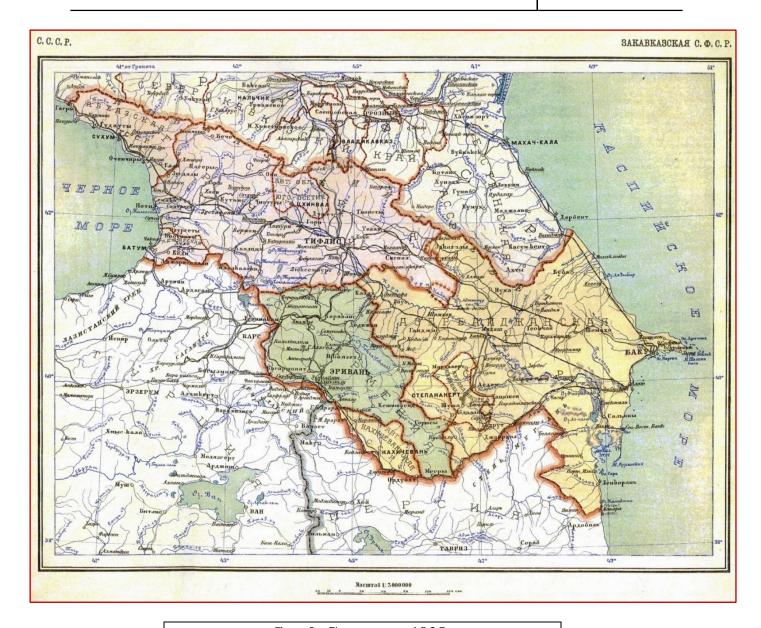
Goycha District. 1918–1920.



Western Azerbaijan (Armenian SSR). 1926.



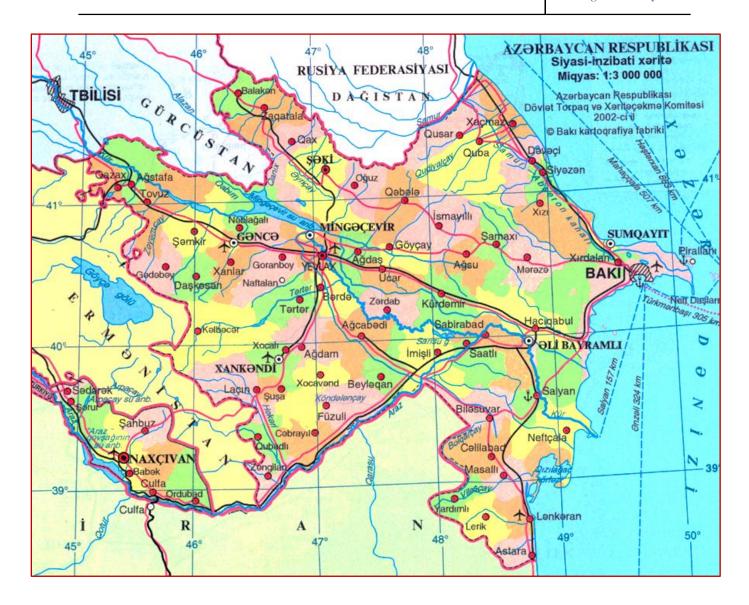
The ethnographic map of the Caucasus. 1926.



South Caucasus. 1928.



Modern map of Western Azerbaijan (Republic of Armenia).



Map of the Republic of Azerbaijan. 2002.